WELCOME! **Bouffard Howard Class Environmental** Assessment (EA) Addendum **Public Information Centre #1**





WELCOME!

Class EA Addendum - Integrated Approach

Study Process

The study is following the requirements of the Municipal Class Environmental Assessment (EA) (2000, as amended). The study will meet the requirements of the "Integrated Approach" which provides an opportunity to fulfill requirements of the Environmental Assessment Act and Planning Act through a coordinated process, where appropriate. **We are a Schedule 'B' Project.**

Class Environmental Assessment

The Class EA Process ensures:

- All relevant social, environmental and engineering factors are considered in the planning and design process
- Public and agency input is integrated into the EA process

SCHEDULE B

Phase 1: Problem / Opportunity

Confirm the study purpose and justification.

We Are Here!

SCHEDULE B

Phase 2: Alternative Solutions

- Identify reasonable alternative solutions to the problem/opportunity
- Overview of existing conditions
- Consult review agencies and the public
- Evaluate alternatives and recommend a solution
- Select the preferred solution
- Document the decision making process for public and agency review (Schedule B)

SCHEDULEC

Phase 3: Alternative Design Concepts

- Identify alternative design concepts
- Detailed review of existing conditions
- Evaluate alternatives and select a recommended design
- Consult review agencies and the public.
- Select the preferred design.

SCHEDULEC

Phase 4: Environmental Study Report

Document the decision making process in an enviornmental study report (ESR) for a Schedule C Project.

SCHEDULE B

Phase 5: Implementation

- Detailed design and construction phase
- Monitor for environmental provisions and commitments

STUDY PURPOSE

Bouffard Howard Class EA Addendum

An addendum is being initiated to two previous Schedule B Class EA studies:

- 1. Bouffard and Howard Planning Districts Master Servicing Study (2002)
- 2. Bouffard and Howard Planning Districts Functional Design Study (August 2005)

Both studies were completed following the requirements of the Municipal Class EA for Schedule B undertakings.


The purpose of the EA Addendum is to review and update both reports and prepare one comprehensive plan for the study area. The EA Addendum will be completed following the Integrated Approach outlined in the Municipal Class EA (2000, as amended) and will include obtaining Planning Act approvals at the same time as the EA approval.

The Addendum process will: Part 1

- Review decisions made in the two previous studies and recommend revisions. The key areas being reviewed include:
- Revisions to drainage area boundaries, including revision to the number and location of stormwater ponds shown in the 2005 study.
- Confirm the location and size of the trunk storm sewers, trunk sanitary sewers and locations of collector and arterial roads.
- Confirm the location and size of natural environment areas and corridors.
- Document the recommended changes in an Addendum Report. Only the changes are subject to public review and input under the EA Act.

Part 2


 Approval for a number of proposed developments in the area, including Draft Plans of Subdivision, Official Plan and Zoning By-law amendments.



BOUFFARD HOWARD

Chronology


2002 Bouffard Howard Secondary Plan and Master Servicing Study



2015 Phase 1 Review of Storm Water Management Servicing Strategy

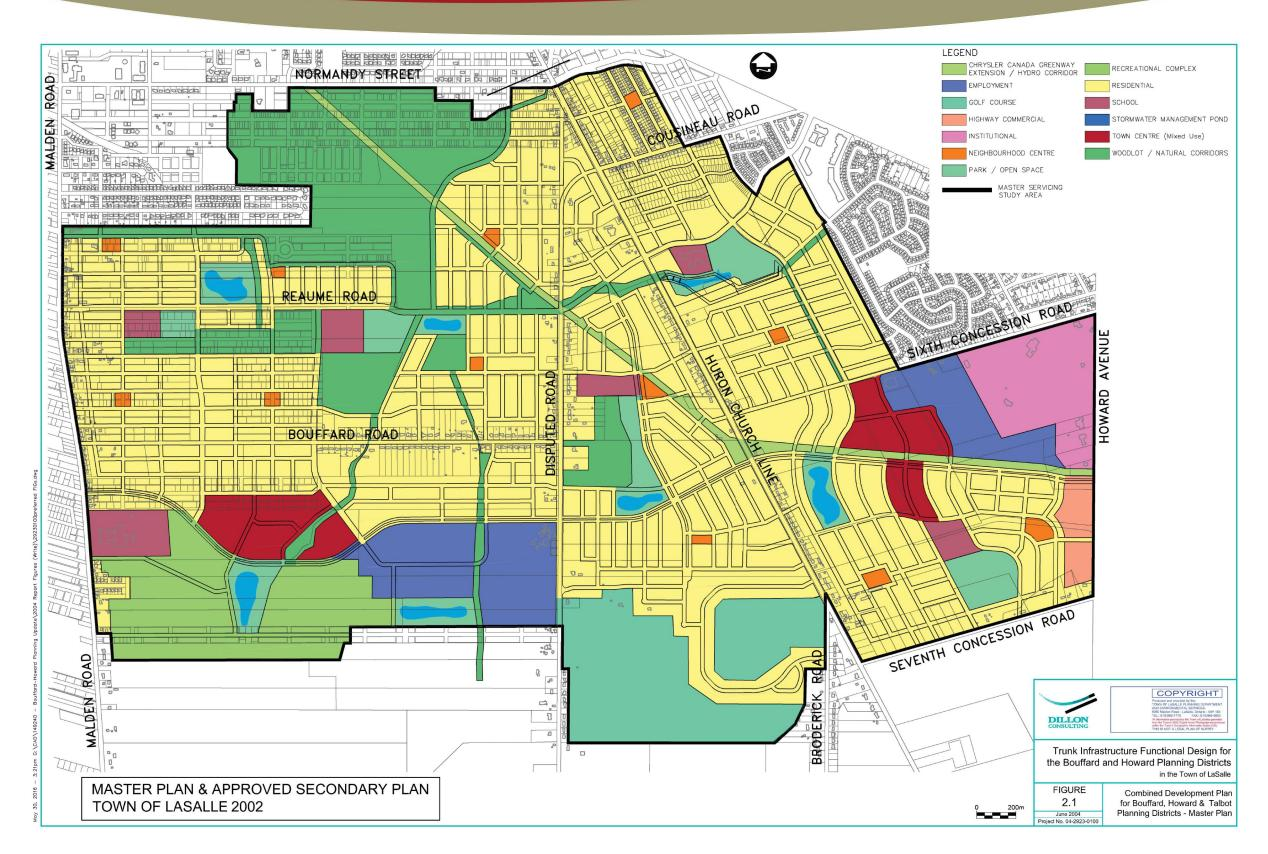
Bouffard and Howard Planning Districts Phase 1 – Review of Storm Water Management Servicing Strategy Town of LaSalle Report

2005 Functional Design Study (Vol. I&II)

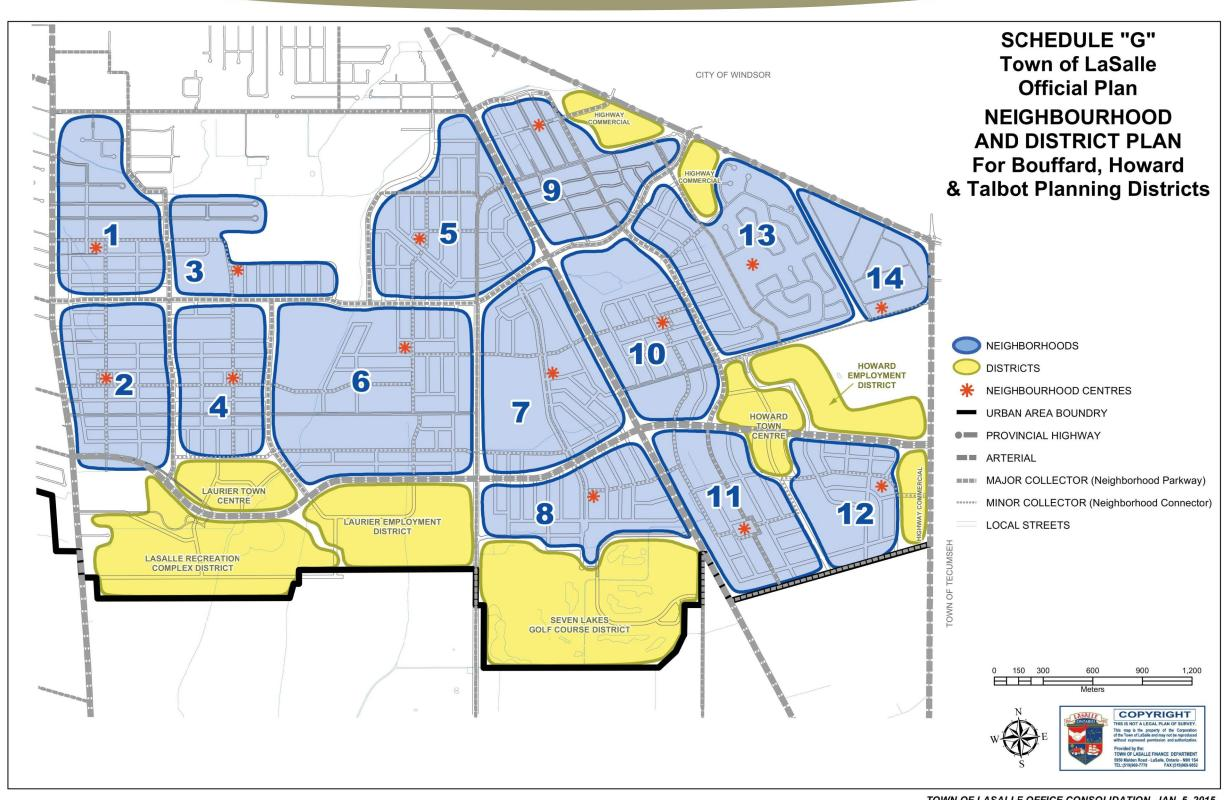


The following panels summarize key information from the previous studies.

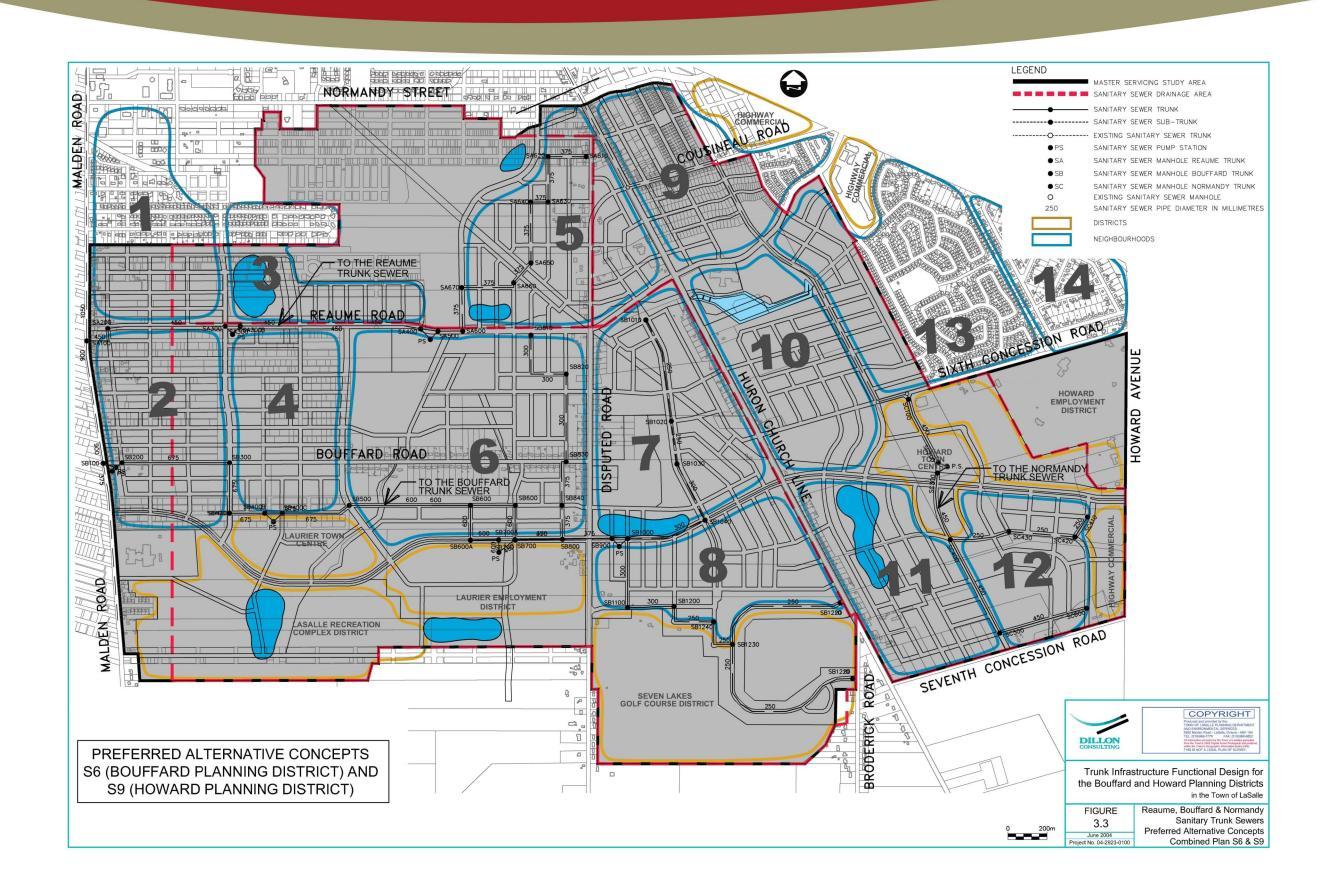
Combined Development Plan for Bouffard, Howard and Talbot Planning Districts (2005)



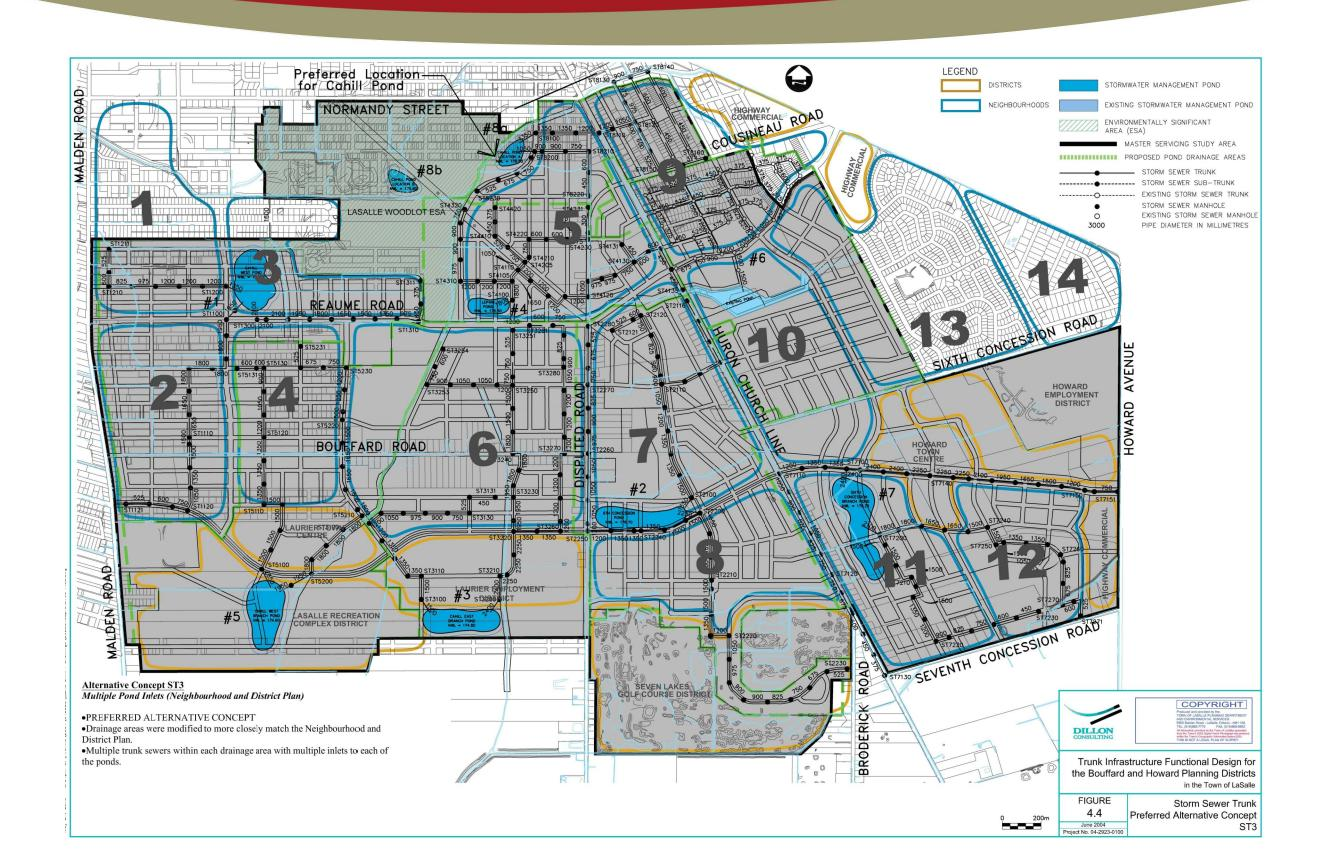
Neighbourhood and District Plan (2005)



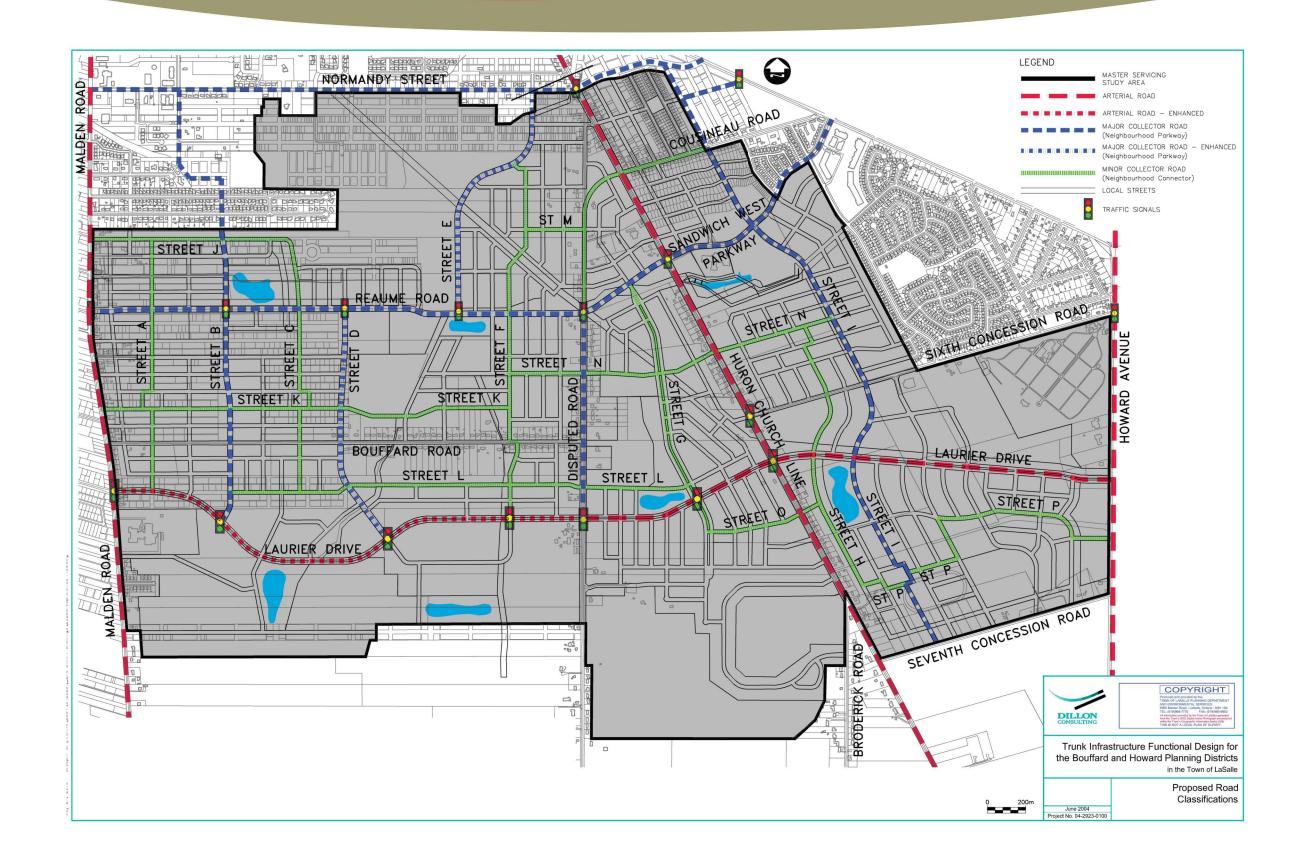
Sanitary Trunk Infrastructure (2005)



Storm Sewer Trunk Infrastructure (2005)

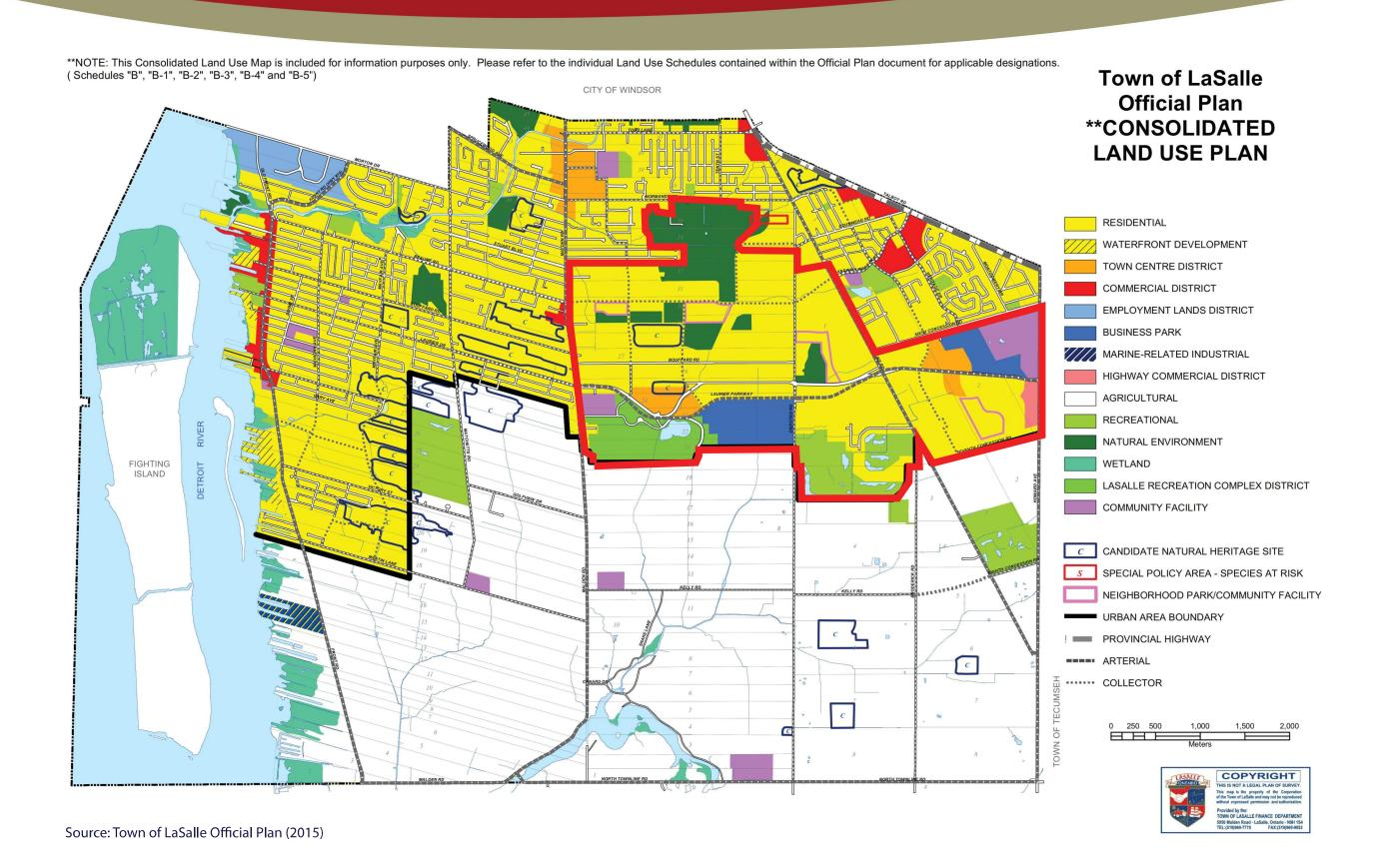


Proposed Road Classification (2005)



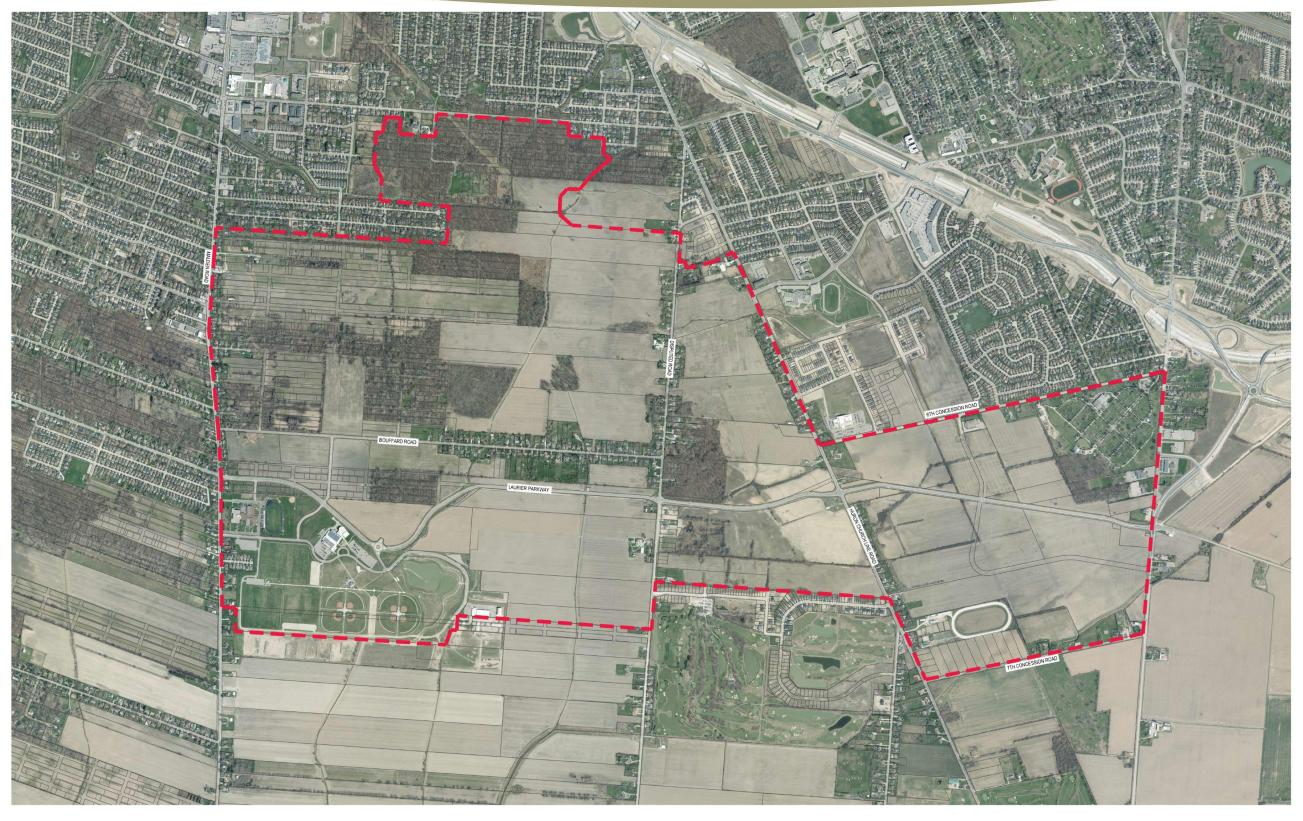
BOUFFARD HOWARD PLANNING CONTEXT

LaSalle Official Plan



BOUFFARD HOWARD STUDY AREA

Class EA Addendum and Planning Approvals - Integrated Approach



Legend



STUDY AREA

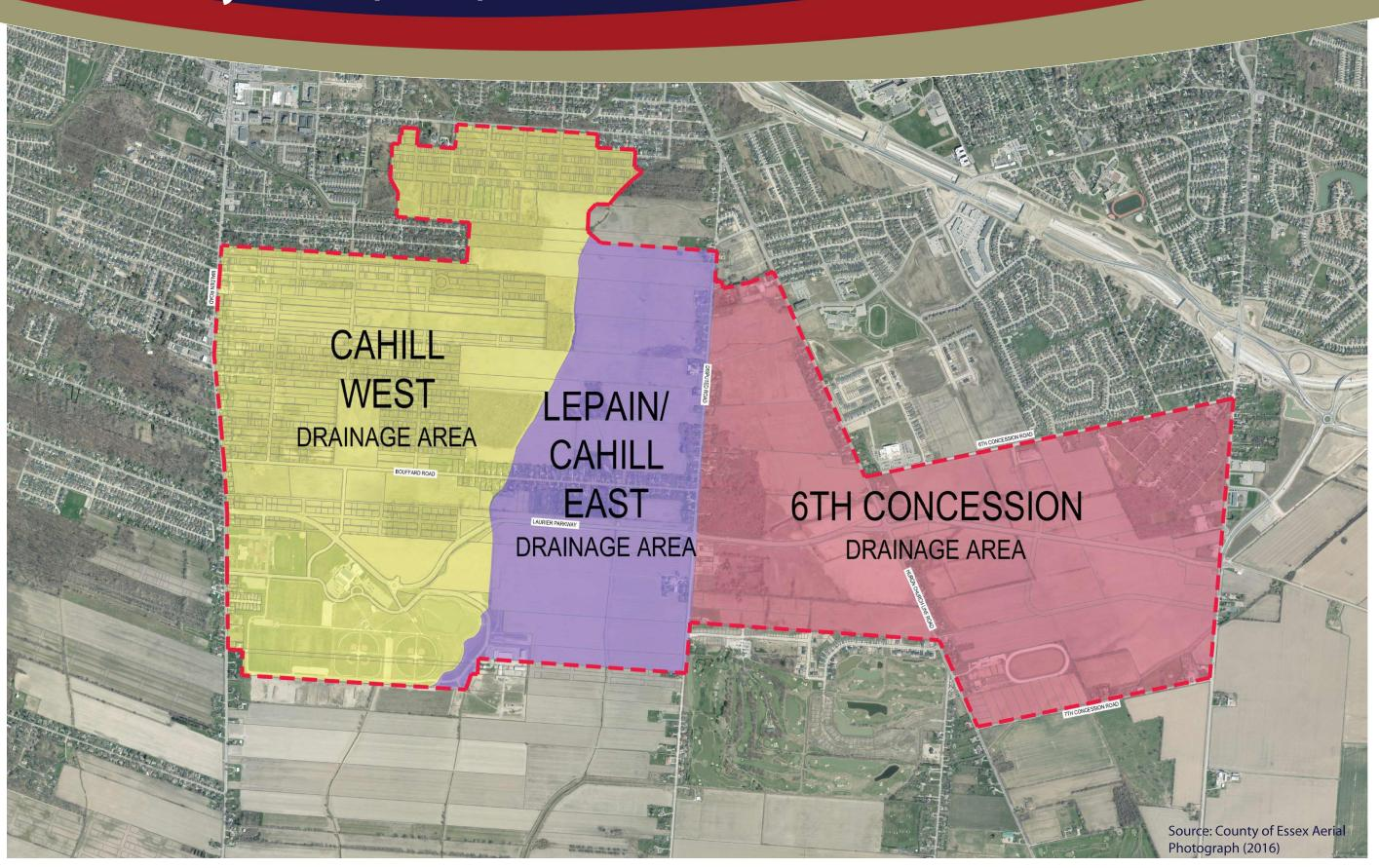
The purpose of this meeting is to receive input on the plans being developed for the study area.

The concepts shown are currently being evaluated, as required under the Class EA process.

Source: County of Essex Aerial Photograph (2016)

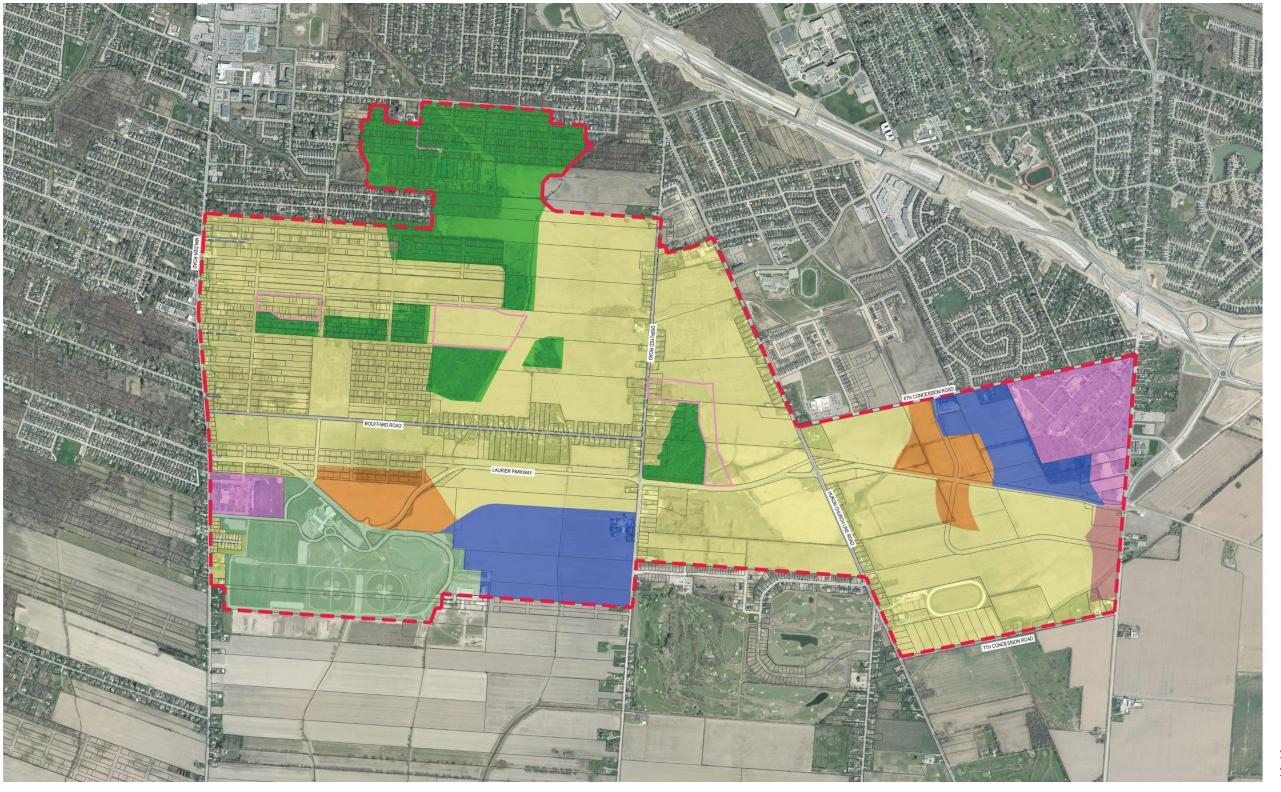
BOUFFARD HOWARD

Study Areas (2016)



OFFICIAL PLAN

Class EA Addendum and Planning Approvals - Integrated Approach



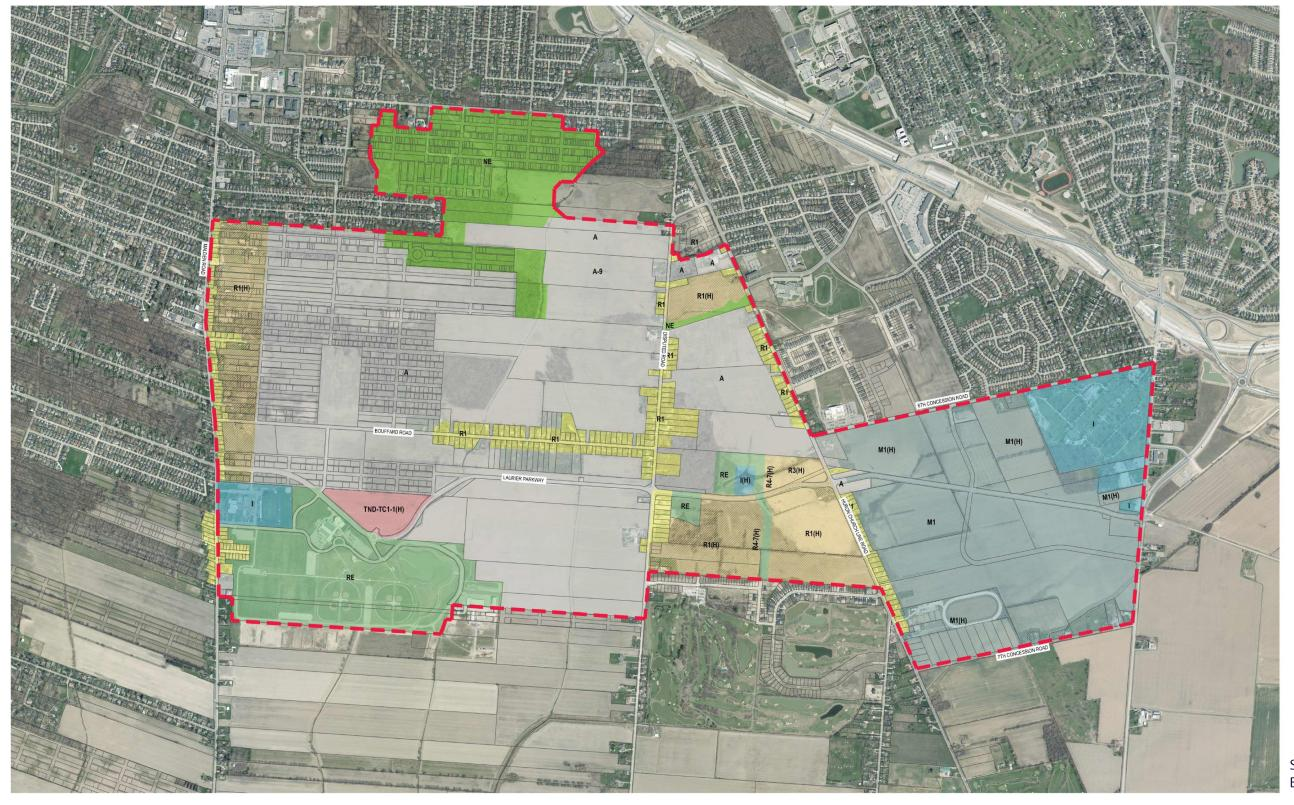
Legend



Source: Town of LaSalle Official Plan (2015) Schedules B-4 & B-5

ZONING BY-LAW

Class EA Addendum and Planning Approvals - Integrated Approach



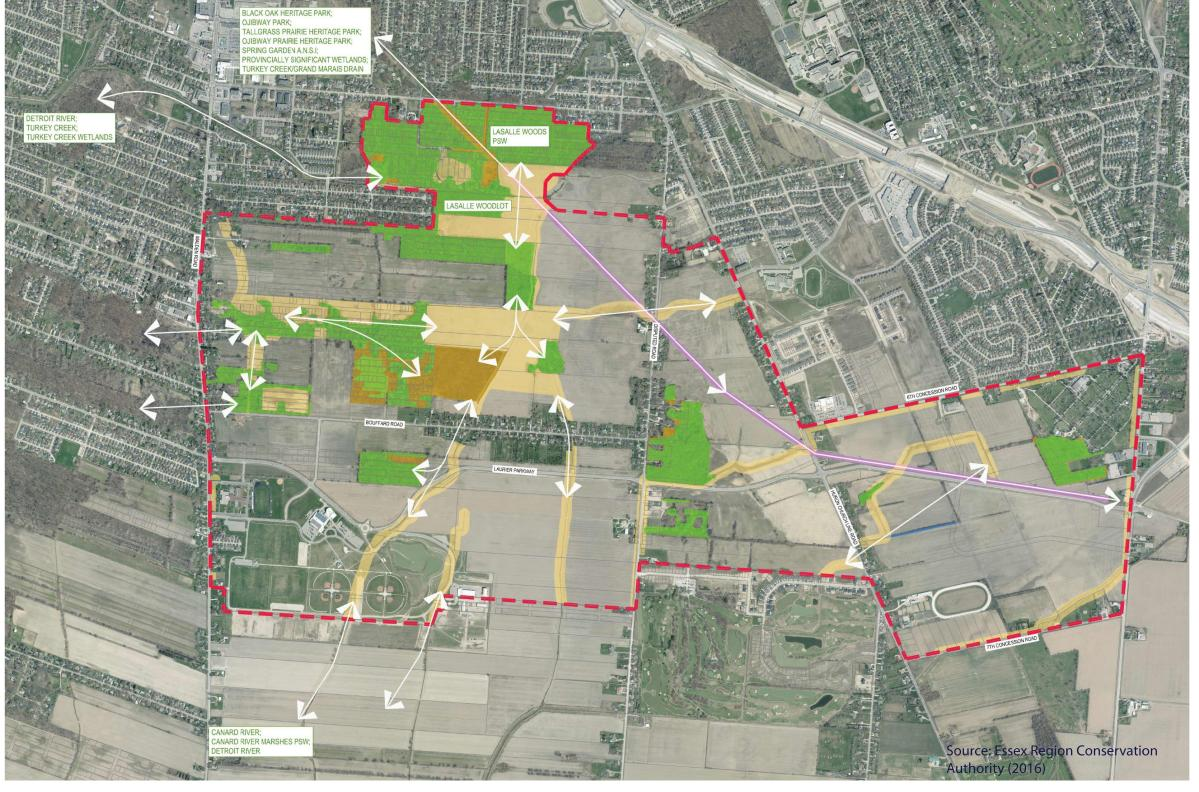
Legend



Source: Town of LaSalle Zoning By-law (2014)

ERCA NATURAL HERITAGE MAPPING & SPECIES AT RISK

Class EA Addendum and Planning Approvals - Integrated Approach



Legend

[[]]

STUDY AREA



FOREST (ERNHSS - ERCA)



NATURAL FEATURE (ERNHSS - ERCA



RESTORATION OPPORTUNITIES (ERCA)



PROPOSED NATURAL AREA LINKAGES



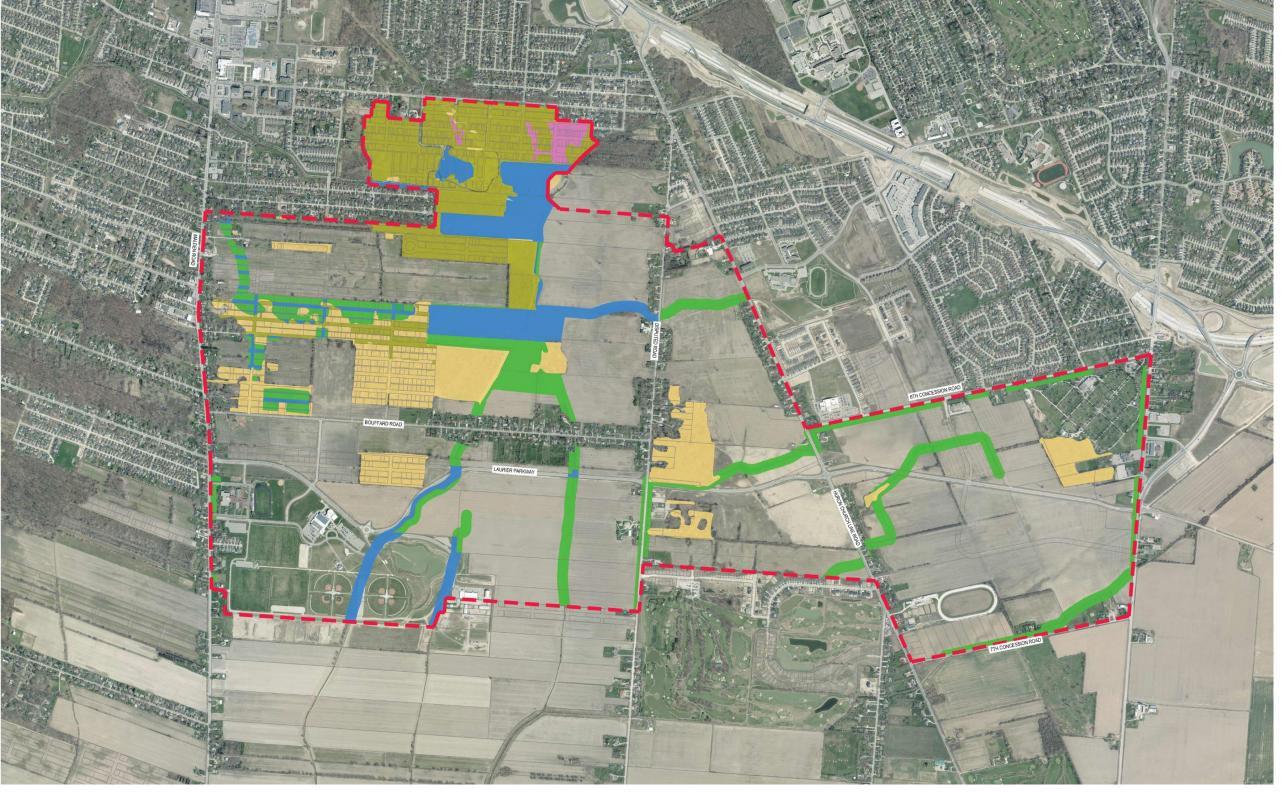
HYDRO CORRIDOR ALIGNMENT

The Natural Heritage System (NHS) will be developed based on existing natural features and providing connections between them, both within the Study Area and beyond. The sensitivity and importance of the natural features within and connected to the Study Area are well documented and well known. The goal is to provide additional natural area to enhance the form and function of the NHS on a landscape scale and provide the opportunity for further connections in the future.

Special attention in the development of the NHS will be given to Species at Risk (SAR) and their habitat requirements. It is the intention to develop the characteristics (size, structure, etc.) of the NHS based on the habitat requirements of the known SAR in this area as well as other factors. Where available, relevant documents, such as Recovery Strategies, Government Response Statements, etc., will be consulted.

ERCA NATURAL HERITAGE MAPPING & SPECIES AT RISK

Class EA Addendum and Planning Approvals - Integrated Approach



Legend



STUDY AREA



ATURAL ENVIRONMENT OVERLAY XISTING VEGETATION)



PROVINCIALLY SIGNIFICANT WETLAND (PSW)



SIGNIFICANT TERRESTRIAL FEATURE



RESTORATION OPPORTUNITY (PRIMARY)

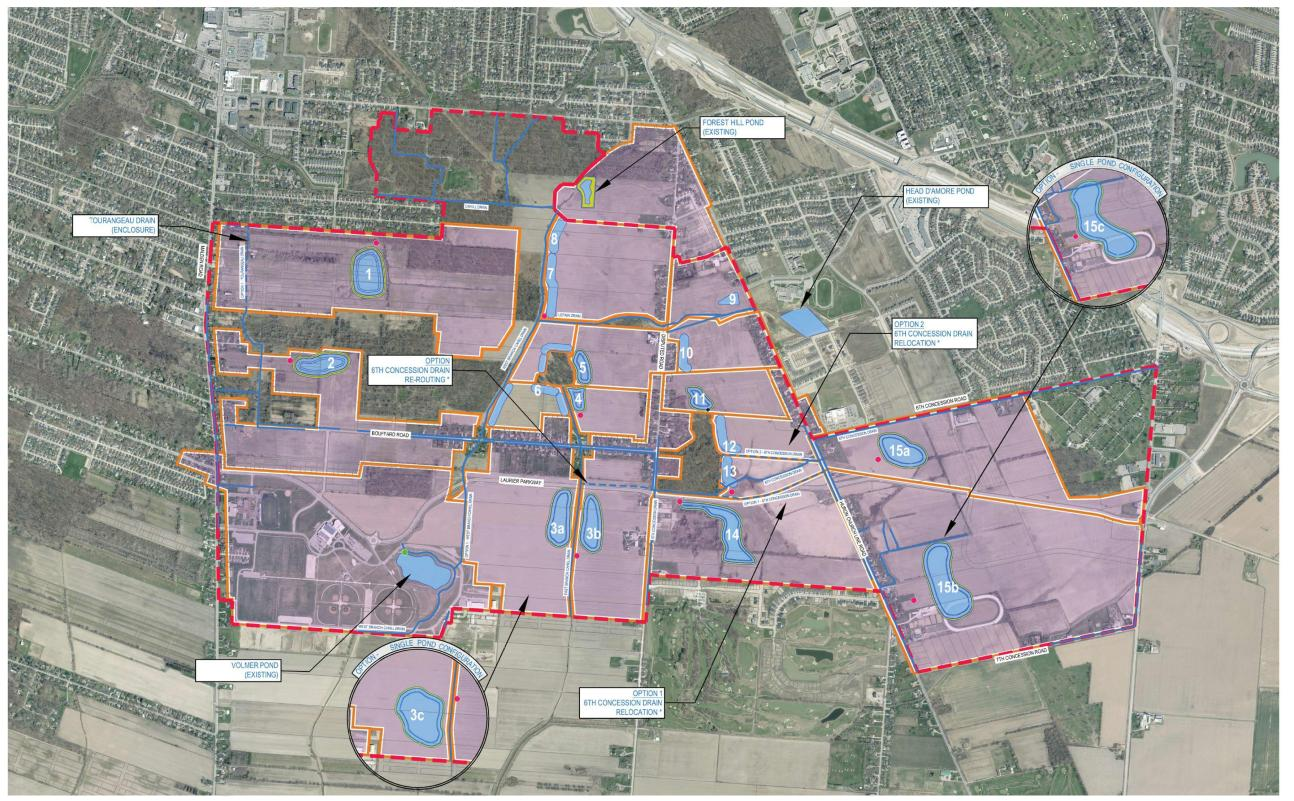


RESTORATION OPPORTUNITY (SECONDARY)

Source: County of Essex (2016)

STORMWATER PONDS

Class EA Addendum and Planning Approvals -**Integrated Approach**



Legend

STUDY AREA

MUNICIPAL DRAIN ALIGNMENT

OPTION FOR NEW DRAIN ALIGNMENT

PROPOSED DRAINAGE BOUNDARY

PROPOSED POND

PROPOSED LINEAR FACILITY

EXISTING PUMP STATION

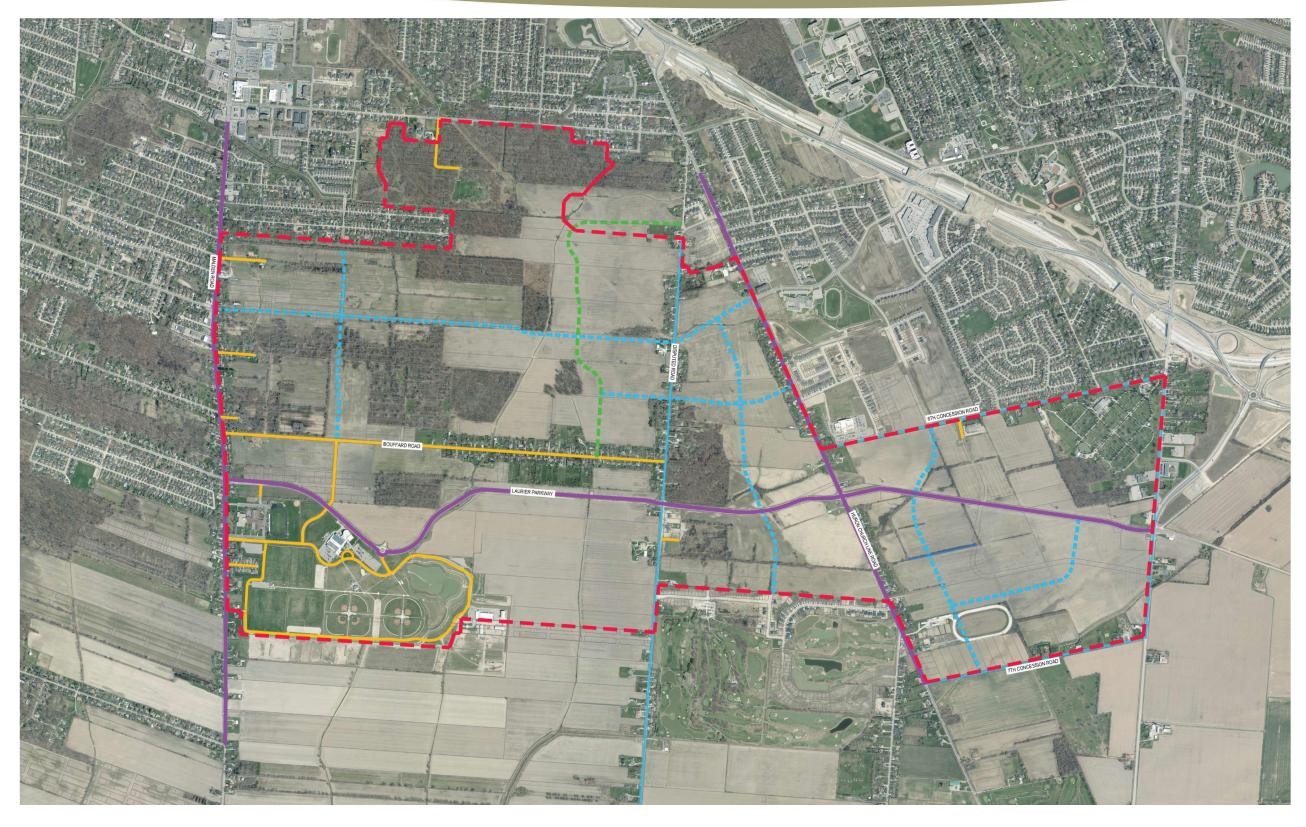
PROPOSED PUMP STATION

Pond locations and drainage area boundaries are currently being evaluated.

Source: County of Essex Aerial Photograph (2016); Essex Region Conservation Authority (2016)

ROAD NETWORK

Class EA Addendum and Planning Approvals - Integrated Approach



Legend

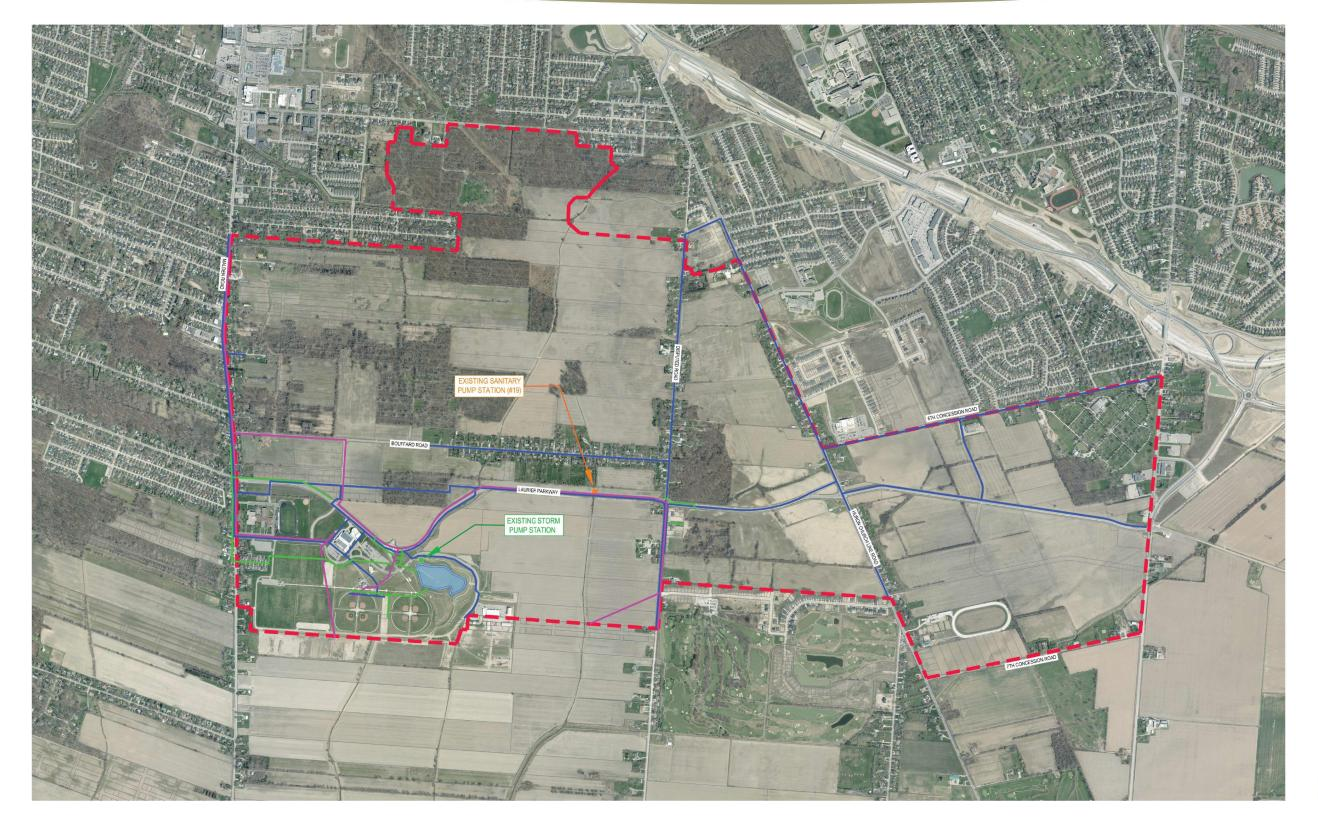


Identification of future collector roads and arterial roadways.

Source: Town of LaSalle Official Plan (2015) Schedule E

EXISTING SERVICE INFRASTRUCTURE

Class EA Addendum and Planning Approvals - Integrated Approach



Legend

STUDY AREA

EXISTING TRUNK SANITARY SEWER

EXISTING TRUNK STORM SEWER



EXISTING WATERMAIN

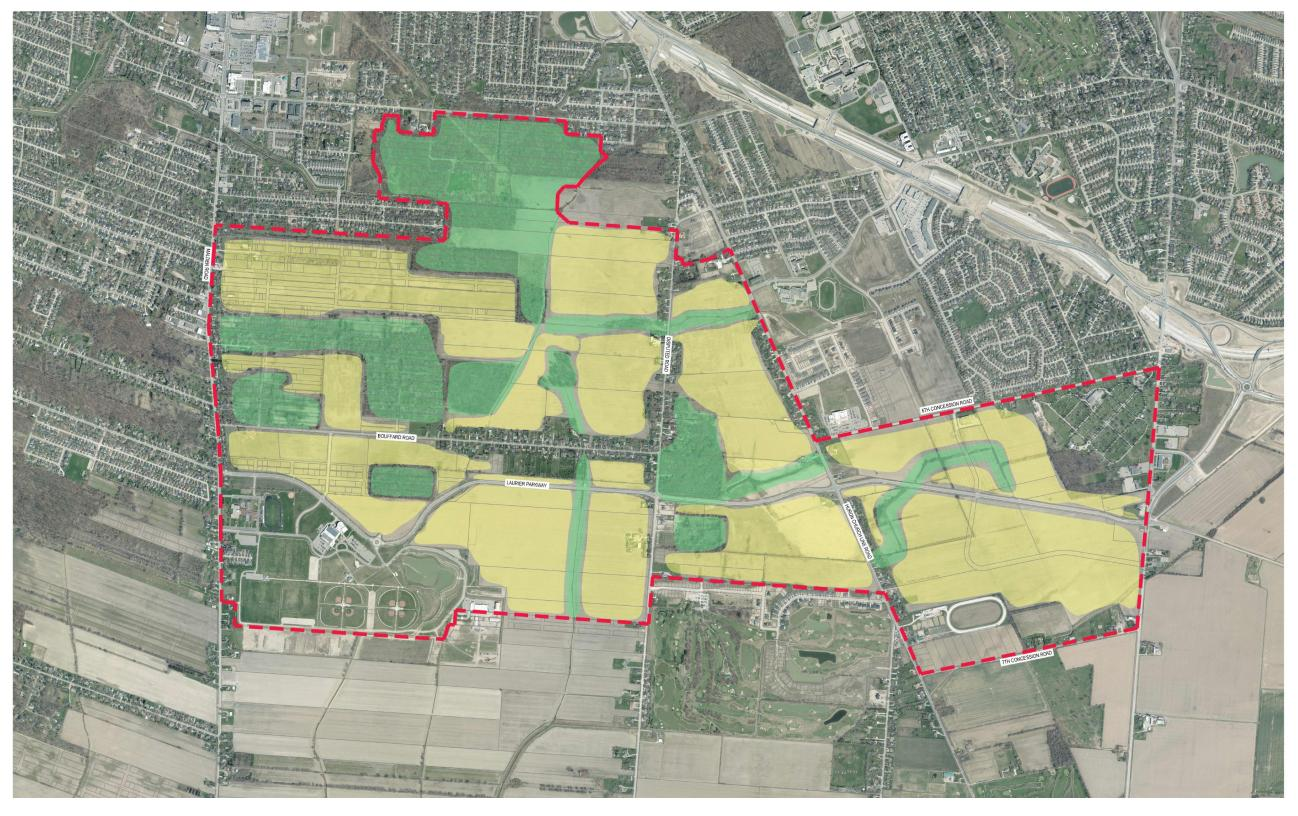


EXISTING SANITARY PUMP STATION

Source: Town of LaSalle Online Mapping (2016)

POTENTIAL DEVELOPMENT AREAS

Class EA Addendum and Planning Approvals - Integrated Approach



Legend



STUDY AREA



HIGH DEVELOPMENT POTENTIAL AREA



LOW DEVELOPMENT POTENTIAL AREA

Source: County of Essex Aerial Photograph (2016)

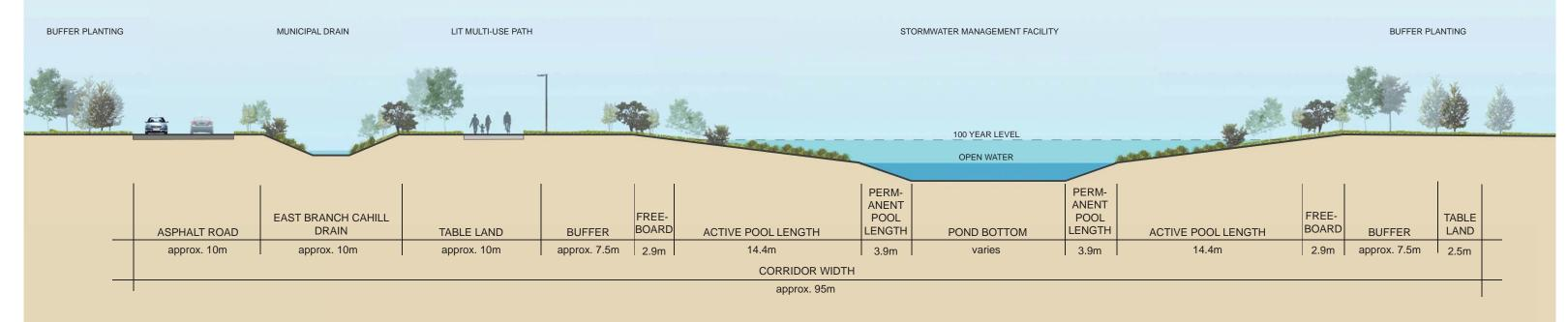
ILLUSTRATIVE CROSS SECTIONS

Class EA Addendum and Planning Approvals - Integrated Approach

East Branch Cahill Drain Cross Section

See Pond #8





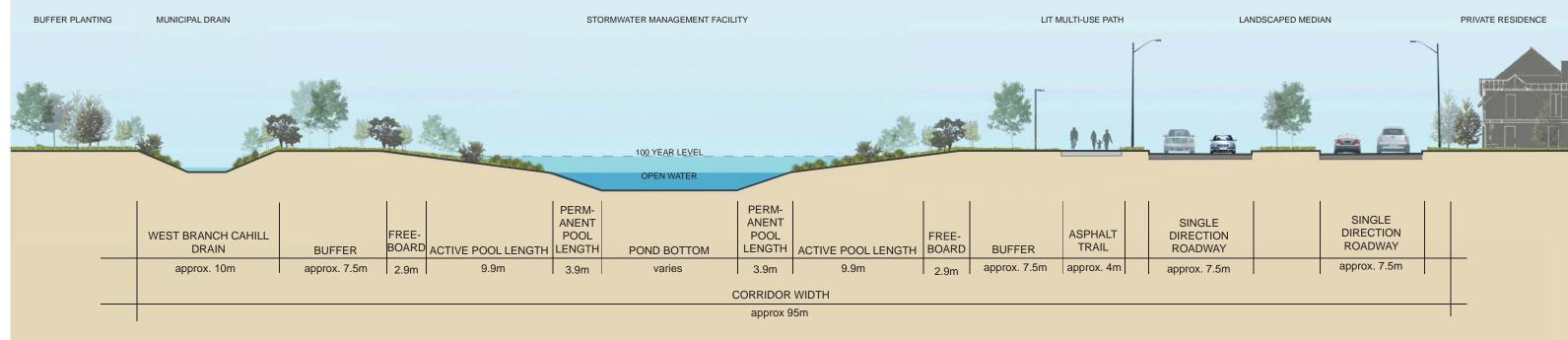
ILLUSTRATIVE CROSS SECTIONS

Class EA Addendum and Planning Approvals - Integrated Approach

West Cahill Branch Drain Cross Section

See Pond #4



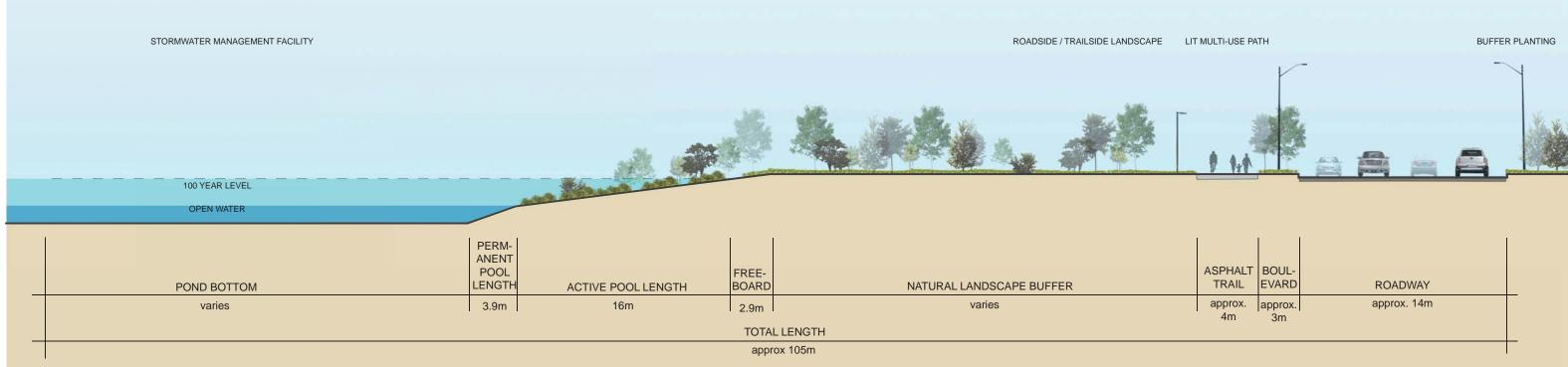


ILLUSTRATIVE CROSS SECTIONS

Class EA Addendum and Planning Approvals - Integrated Approach


Pond #2 Cross Section





NEXT STEPS

Class EA Addendum and Planning Approvals - Integrated Approach



Thank You For Attending!

Your input is important to the outcome of this project.

Please complete a comment form and return it by:

June 17, 2016

Personal information collected and recorded at the Public Information Centre or submitted in writing on this subject is collected under the authority of the Municipal Act, 2011 and will be used by members of Council and Town of LaSalle staff in their review of this matter. With the exception of personal information, all comments will become part of the public record.